
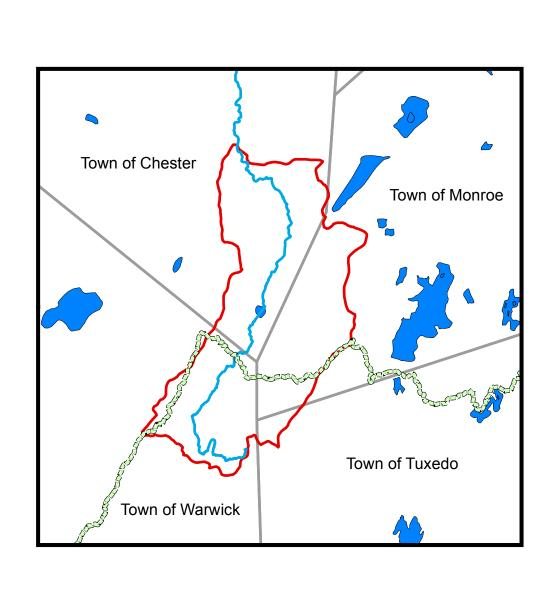
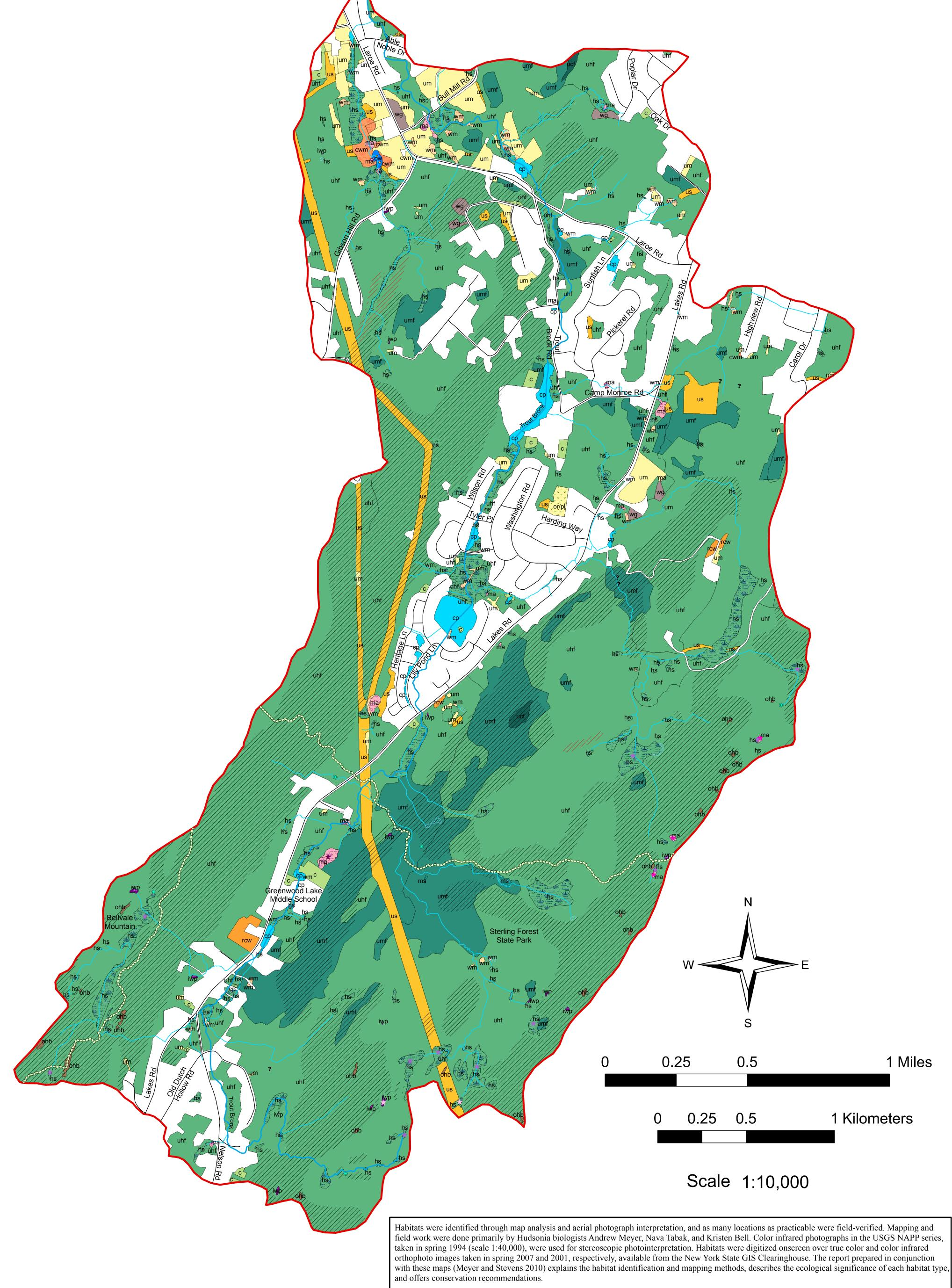
## SIGNIFICANT HABITATS OF THE TROUT BROOK WATERSHED, ORANGE COUNTY, NY





An important caution:

This map is suitable for general land-use planning, but is not suitable for detailed planning and site design, or for jurisdictional determinations (e.g., for wetlands). Boundaries of wetlands and other habitats depicted here are only approximate.



Road locations and names were obtained from the Orange County GIS website and modified by Hudsonia where necessary. The general location of the

Funding for this project was part of a settlement between the New York State Department of Environmental Conservation and a business corporation for

Some habitat can only be identified in the field. Question marks on the map indicate some unchecked areas where such habitats may occur.

This map was created using ArcView 9.2 GIS software and printed on a Hewlett Packard DesignJet 800PS plotter.

For more information contact Andrew Meyer or Gretchen Stevens, Hudsonia Ltd., 845-758-0600.

website, and modified by Hudsonia to better reflect its location.

violations of the Environmental Conservation Law.

Appalachian Trail was published by the Appalachian Trail Conservancy and National Park Service (2007), obtained from the Appalachian Trail Conservancy

